## HIW/18/36

Mid Devon Highways and Traffic Orders Committee 11 June 2018

### Annual Local Waiting Restriction Programme

Report of the Chief Officer for Highways, Infrastructure Development and Waste

Please note that the following recommendations are subject to consideration and determination by the Committee before taking effect.

#### Recommendation: It is recommended that:

- (a) work on the annual waiting restrictions programme process for 2018/2019 is noted;
- (b) the recommendations contained in Appendix I and II to this report are agreed and subject to consultation with local Members on the details, the proposals are advertised.

### 1. Background

The County Council regularly receives requests for waiting restrictions to be introduced or amended. These can be difficult to deliver due to resource and funding pressures which can then have a negative impact on the County Council's relationship with local communities.

Recognising this difficulty, a managed process has been developed to deliver an Annual Local Waiting Restriction Programme for each HATOC area for the funding and delivery of waiting restriction schemes.

The 2017/18 programme dealt with nearly 400 proposals across Devon. These were mainly amendments to Yellow Lines and Limited Waiting, thought to be non-controversial, which had been requested by communities or by local Highway Officers.

Building on the success of this process, officers propose that a further programme is developed for 2018/19 to again include minor aids to movement improvements such as drop crossing, footway improvements and bollards.

#### 2. Proposal

Cabinet has allocated an amount of £100,000 countywide from the On-Street Parking Account to this process in 2018/19 which equates to an amount of £12,500 to each HATOC area.

Approval is sought for the 2018/19 programme for this Committee's area. It is proposed that the schemes identified in Appendices I and II form the programme.

Following confirmation of the detail with the locally affected County Members and Chair of HATOC the proposals will then be advertised.

# 3. Consultations

Following advertisement:

- Proposals which do not attract objections can be implemented without the need to report back to Committee.
- Proposals which attract minor objections should be determined under delegated powers by the Chief Officer in consultation with the Local Member and the Chair of HATOC.
- Proposals attracting significant objections will be reported to the next available HATOC.

# 4. Specific Proposals

Specific Waiting Restriction Proposals are listed in Appendix I with plans of the proposals shown in Appendix II.

There are currently no proposals for minor aids to movement improvements for this year's programme.

# 5. Financial Considerations

The total costs of the scheme are contained within a countywide budget of £100,000 which has been allocated from the On-Street Parking Account.

There will be a cost to the Council in advertising a new Traffic Order for each Committee Area, this will be approximately £1,500. In addition, the costs of any changes to signing or lining will be attributed to that Order.

# 6. Environmental Impact Considerations

The proposals are intended to rationalise on-street parking and improve mobility and access within the district and are designed to:

- Encourage turnover of on-street parking to benefit residents and businesses.
- Enable enforcement to be undertaken efficiently.
- Encourage longer term visitors to use off street car parks.
- Encourage commuters to make more sustainable travel choices eg Car Share, Public Transport, Walking and Cycling.
- Assist pedestrians and other vulnerable road users in crossing the highway.

The Environmental effects of the scheme are therefore positive.

# 7. Equality Considerations

There are not considered to be any equality issues associated with the proposals. The impact will therefore be neutral.

# 8. Legal Considerations

The lawful implications and consequences of the proposal have been considered and taken into account in the preparation of this report.

When making a Traffic Regulation Order it is the County Council's responsibility to ensure that all relevant legislation is complied with. This includes Section 122 of the Road Traffic Regulation Act 1984 that states that it is the duty of a local authority, so far as practicable, secures the expeditious, convenient and safe movement of traffic and provision of parking

facilities. It is considered that the proposals comply with Section 122 of the Act as they practically secure the safe and expeditious movement of traffic in the South Hams District.

## 9. Risk Management Considerations

There are thought to be no major safety issues arising from the proposals.

### **10.** Public Health Impact

There is not considered to be any public health impact.

## 11. Reasons for Recommendations

The proposals rationalise existing parking arrangements within the Mid Devon District by:

- Encouraging turnover of on-street parking to benefit residents and businesses.
- Enabling enforcement to be undertaken efficiently.
- Encouraging longer term visitors to use off-street car parks.
- Encouraging those working in the town make more sustainable travel choices eg Car Share, Public Transport, Walking and Cycling.

The proposals contribute to the safe and expeditious movement of traffic in the Mid Devon District and therefore comply with S 122 of the Road Traffic Regulation Act 1984.

Meg Booth Chief Officer for Highways, Infrastructure Development and Waste

## **Electoral Divisions: All in Mid Devon District**

Local Government Act 1972: List of Background Papers

Contact for enquiries: Mike Jones

Room No: ABG Lucombe House

Tel No: 01392 383000

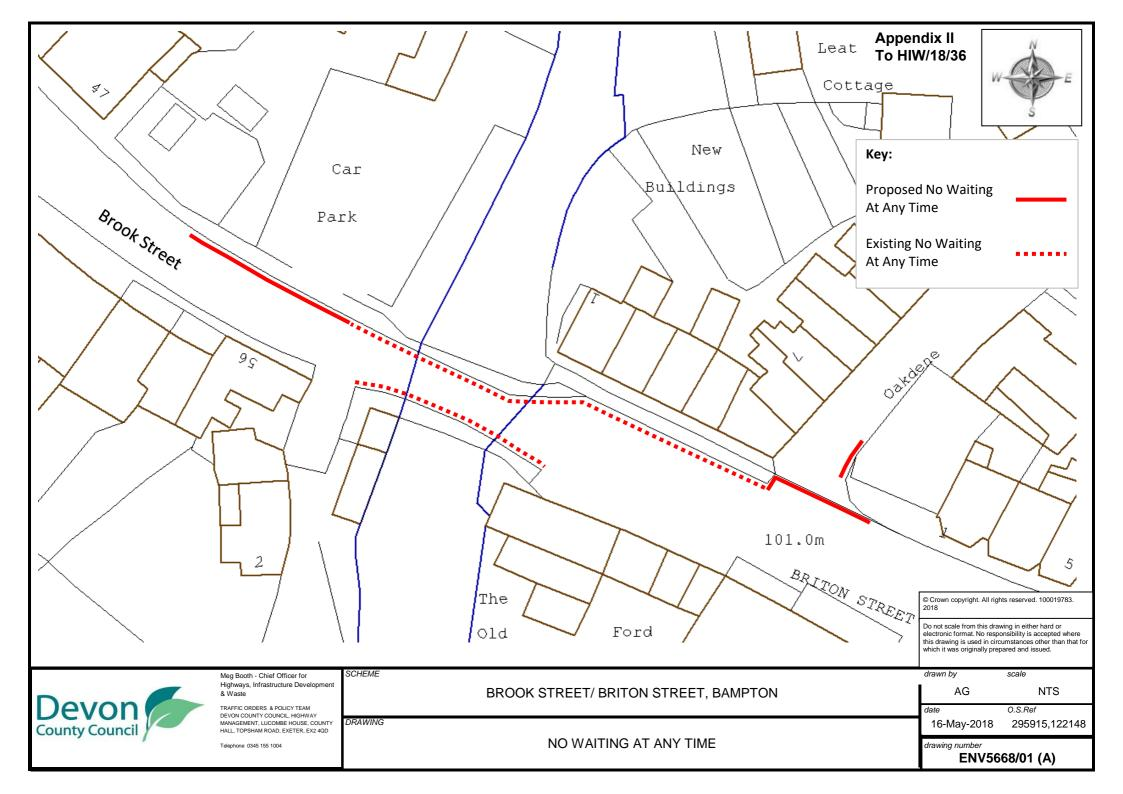
Background Paper	Date	File Ref.
None		

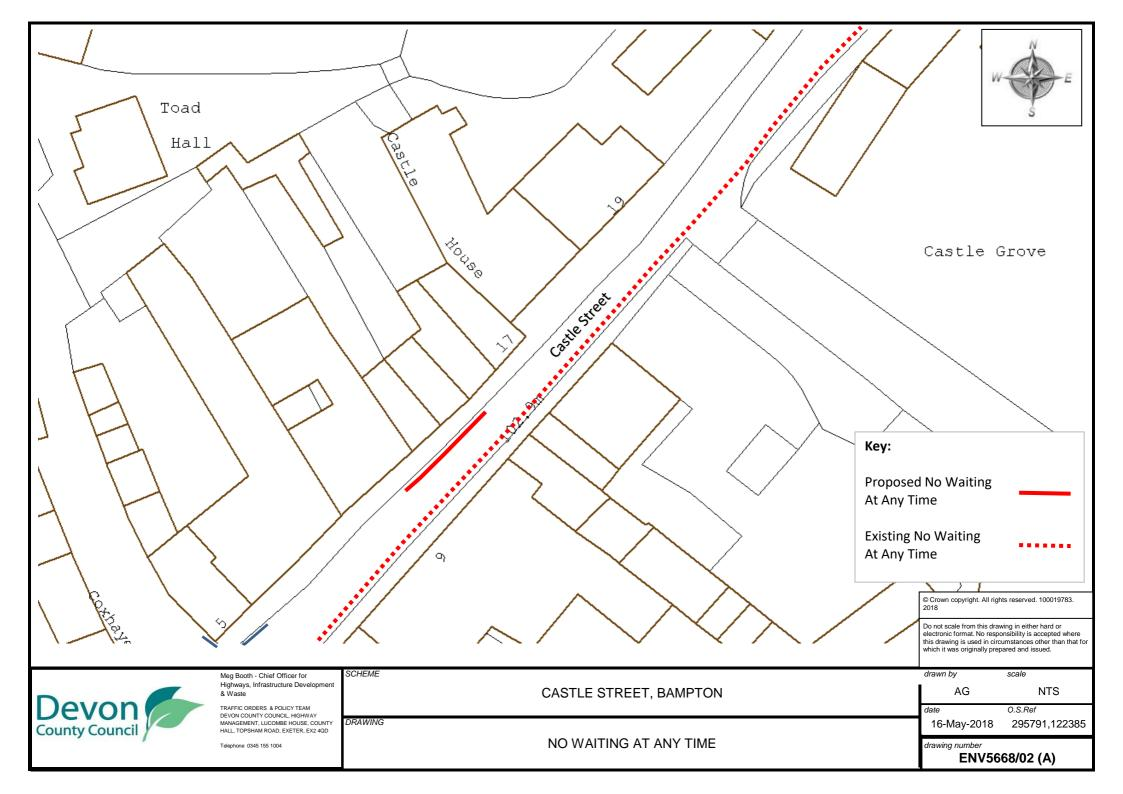
mj300518mdh sc/cr/ Annual Local Waiting Restriction Programme 03 010618

# Mid Devon Highways and Traffic Orders Committee Annual Waiting Restriction Programme Proposals to be Advertised

Plan Reference	Location	Parish/Town	County Councillor	Proposals	Statement of reasons
ENV5668/01	Brook Street and Briton Street	Bampton	Polly Colthorpe	Extend existing length of No Waiting At Any Time.	To prevent inappropriate and obstructive parking and maintain visibility.
ENV5668/02	Castle Street	Bampton	Polly Colthorpe	New length of No Waiting At Any Time.	To prevent obstructive parking and maintain vehicle flows by providing a passing place.
ENV5668/03	Fore Street	Bradninch	John Berry	Extend existing length of No Waiting At Any Time.	To prevent inappropriate and obstructive parking.
ENV5668/04	Hele Road junction with Dukes Orchard	Bradninch	John Berry	Extend existing and implement new lengths of No Waiting At Any Time.	To prevent inappropriate and obstructive parking and maintain visibility.
ENV5668/05	Cullompton Hill	Bradninch	John Berry	New length of No Waiting At Any Time.	To prevent inappropriate and obstructive parking.
ENV5668/06	Bewsley Hill	Copplestone	Nick Way	Extend existing No Waiting At Any Time.	To prevent inappropriate and obstructive parking.
ENV5668/07	Duke Street junction with Rivermead	Cullompton	John Berry	Extend existing and implement new lengths of No Waiting At Any Time.	To prevent inappropriate and obstructive parking and prevent damage to the footway.
ENV5668/08	Crow Green	Cullompton	John Berry	Extend existing lengths of No Waiting At Any Time.	To prevent inappropriate and obstructive parking and prevent damage to the footway.
ENV5668/09	Exeter Road junction with Ploudal Road	Cullompton	John Berry	New length of No Waiting At Any Time.	To prevent inappropriate and obstructive parking and maintain visibility.

Plan Reference	Location	Parish/Town	County Councillor	Proposals	Statement of reasons
ENV5668/10	Willand Road	Cullompton	John Berry	Extend existing and implement new lengths of No Waiting At Any Time.	To prevent inappropriate and obstructive parking.
ENV5668/12	Banksia Close	Tiverton	Colin Slade	New lengths of No Waiting At Any Time.	To prevent inappropriate and obstructive parking and maintain visibility.
ENV5668/13	Cowleymoor Road	Tiverton	Colin Slade	Extend existing length of No Waiting At Any Time.	To prevent inappropriate and obstructive parking and maintain visibility for pedestrians crossing the road.
ENV5668/14	Orchard Leigh	Tiverton	Polly Colthorpe	Extend existing length of No Waiting At Any Time.	To prevent inappropriate and obstructive parking.
ENV5668/15	North Devon Cottage Road	Tiverton	Polly Colthorpe	New lengths of No Waiting At Any Time.	To prevent inappropriate and obstructive parking and prevent damage to the footway.
ENV5668/16	Bartows Causeway	Tiverton	Polly Colthorpe	New length of No Waiting At Any Time.	To prevent inappropriate and obstructive parking.
ENV5668/17	Tiverton Way	Tiverton	Colin Slade	New length of No Waiting At Any Time.	To prevent inappropriate and obstructive parking.
ENV5668/18	Canal Hill	Tiverton	Colin Slade	Extend existing lengths of No Waiting At Any Time.	To prevent inappropriate and obstructive parking.
ENV5668/19	Halsbury Road	Tiverton	Colin Slade	New lengths of No Waiting At Any Time.	To prevent inappropriate and obstructive parking.
ENV5668/20	Melbourne Street	Tiverton	Polly Colthorpe	School Keep Clear to be made mandatory and new lengths of No Waiting At Any Time.	To prevent inappropriate parking outside the school.
ENV5668/21	Fore Street junction with Bridge Street	Uffculme	Ray Radford	New length of No Waiting At Any Time.	To prevent inappropriate and obstructive parking and maintain visibility.

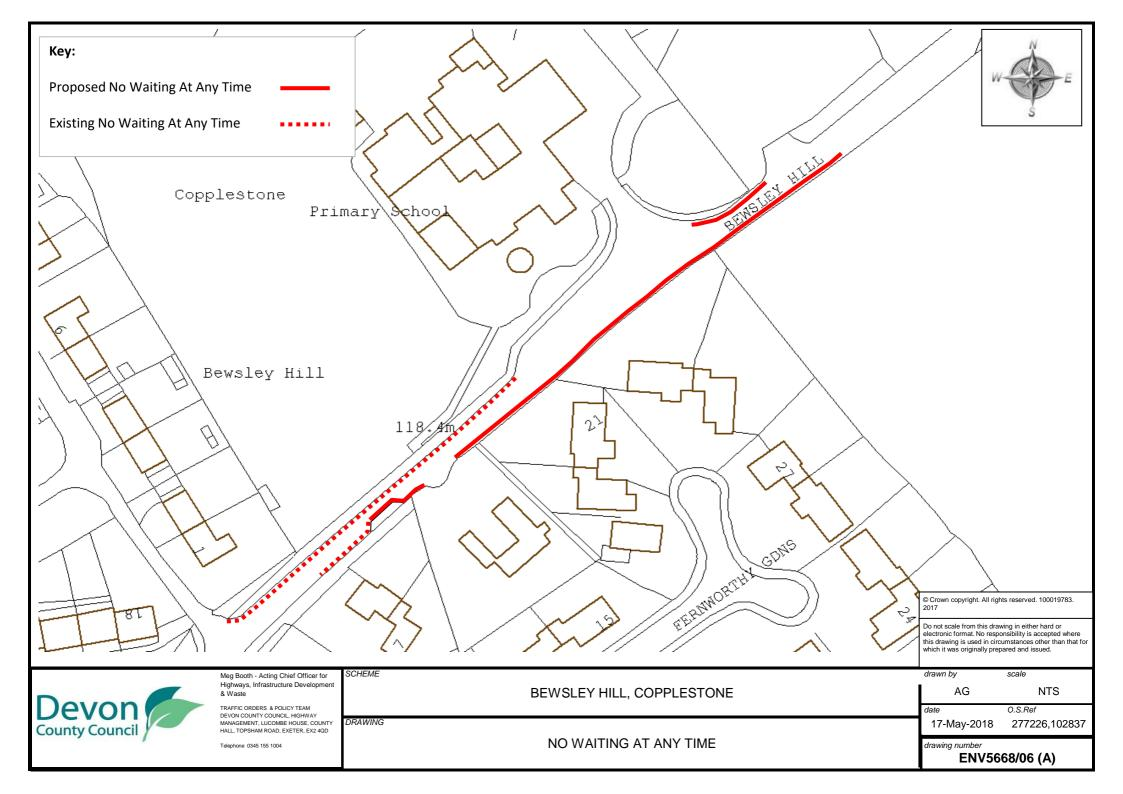


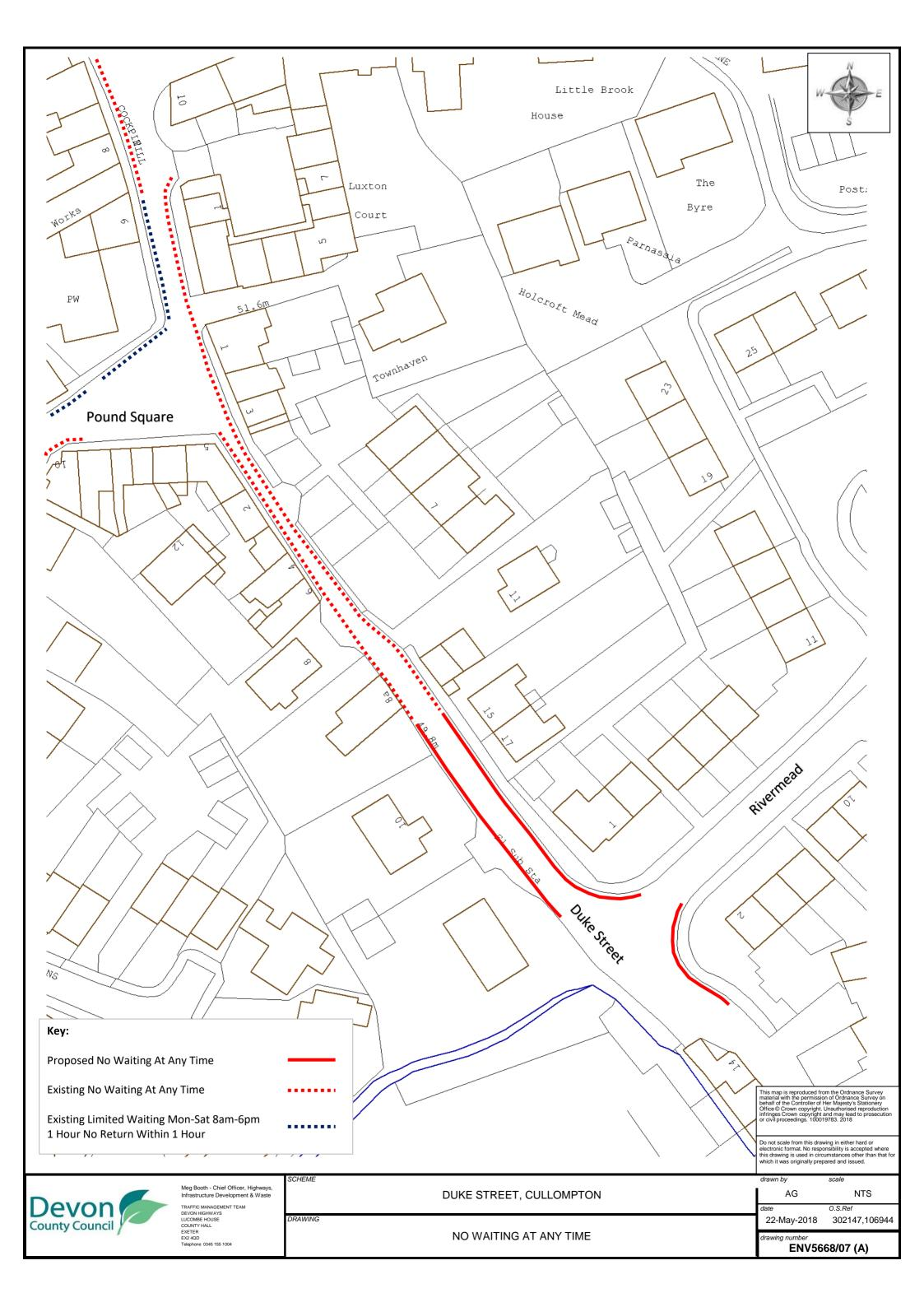


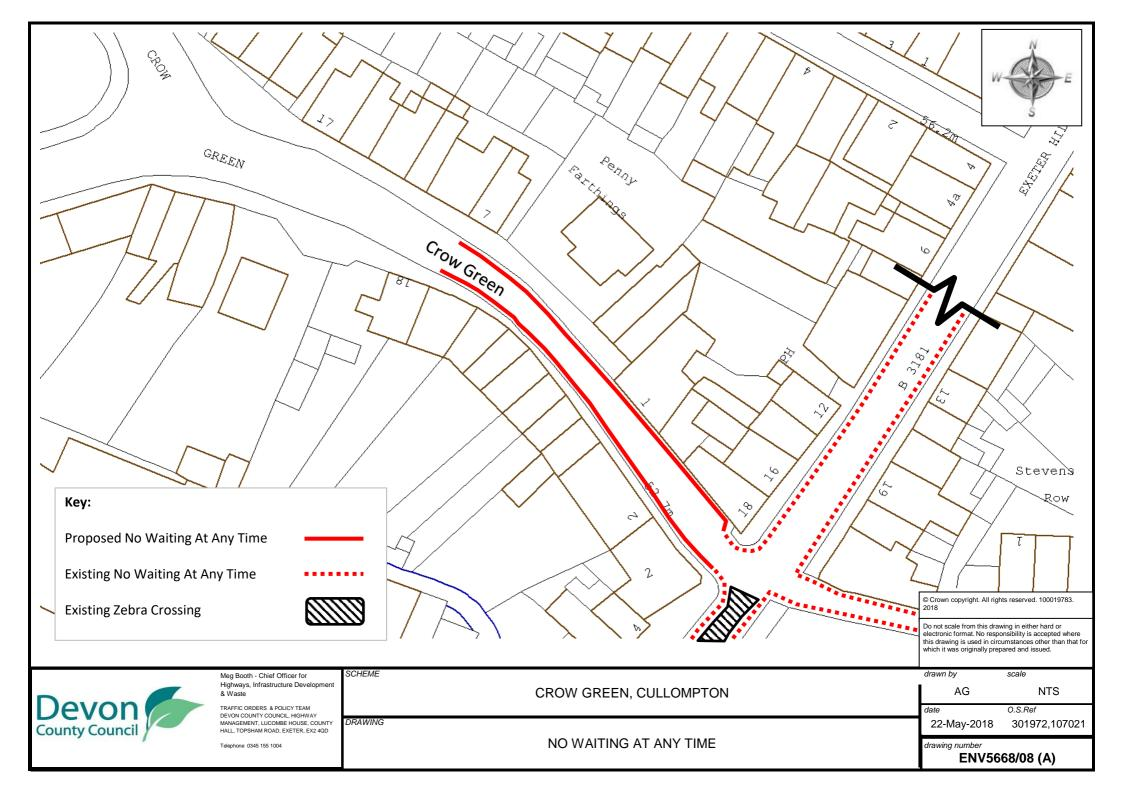
	Key: Proposed No Waiting At Any Time Existing No Waiting At Any Time Existing Bus Stop Clearway Existing Disabled Advisory Bay	4 60	GP
		Fore street	Parsonage Street
Devon County Council	Meg Booth - Chief Officer for Highways, Infrastructure Development & Waste TRAFFIC OCURTY COUNCIL, HIGHWAY	SCHEME FORE STREET, BRADNINCH	© Crown copyright. All rights reserved. 100019783. 2018 Do not scale from this drawing in either hard or electronic format. No responsibility is accepted where this drawing is used in circumstances other than that for which it was originally prepared and issued. drawn by scale AG NTS date O.S.Ref
County Council	MANAGEMENT, LUCOMBE HOUSE, COUNTY HALL, TOPSHAM ROAD, EXETER, EX2 4QD Telephone 0345 155 1004	DRAWING NO WAITING AT ANY TIME	17-May-2018 300069,104174 drawing number ENV5668/03 (A)

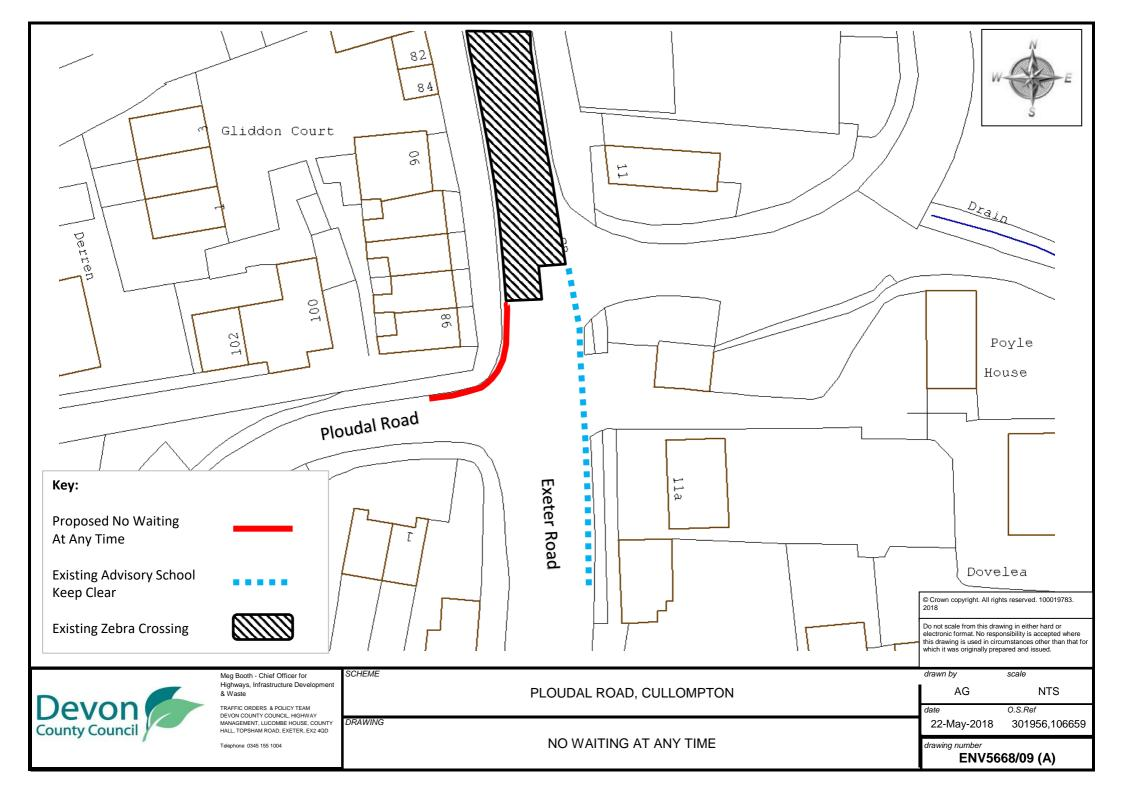
Key: Proposed No Waiting At Any Time		Tangl
Existing No Waiting At Any Time		
	Hele Road	F
Capulets		
		© Crown copyright. All rights reserved. 100019783. 2018
/		Do not scale from this drawing in either hard or electronic format. No responsibility is accepted where this drawing is used in circumstances other than that for which it was originally prepared and issued.
Highways,	Duckes ORCHARD, BRADNINCH	drawn by scale AG NTS
County Council	DERS & POLICY TEAM INTY COUNCIL INGHWAY NT, LUCOMBE HOUSE, COUNTY HAM ROAD, EXETER, EX2 40D 346 155 1004	date O.S.Ref 17-May-2018 299808,103840 drawing number ENV5668/04 (A)

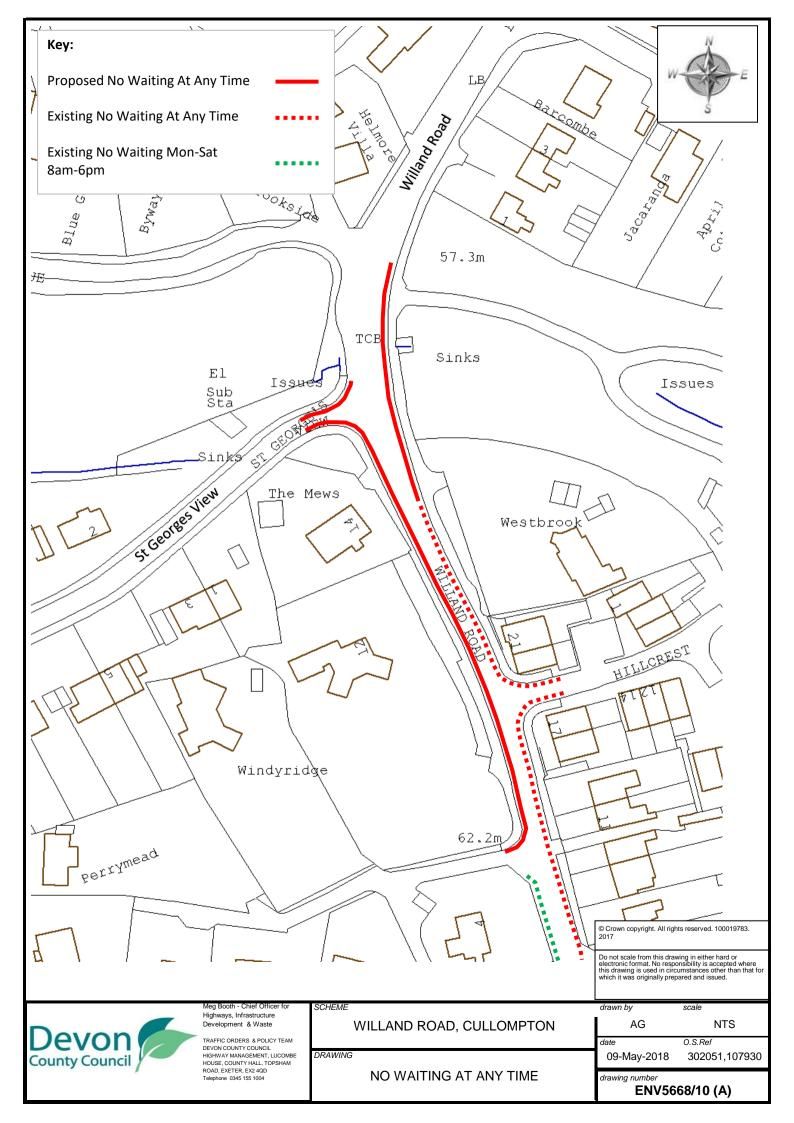
			Contraction of the second seco
HIRGGINDON CL		CULIUM TON HILLIN CULIUM TON HILLIN CULIUM TON HILLIN CULIUM TON HILLIN CULIUM TON HILLIN Existing Advi Disabled Bay	sory
Devon County Council	Highways, Infrastructure Development & Waste TRAFFIC ORDERS & POLICY TEAM DEVON COUNTY COUNCIL HIGHWAY	SCHEME ROAD FROM CULLOMPTON HILL TO TRINITY CROSS, BRADNINCH DRAWING	drawn by scale   AG NTS   date O.S.Ref   17-May-2018 300195,104302
,	Telephone 0345 155 1004	NO WAITING AT ANY TIME	drawing number ENV5668/05 (A)

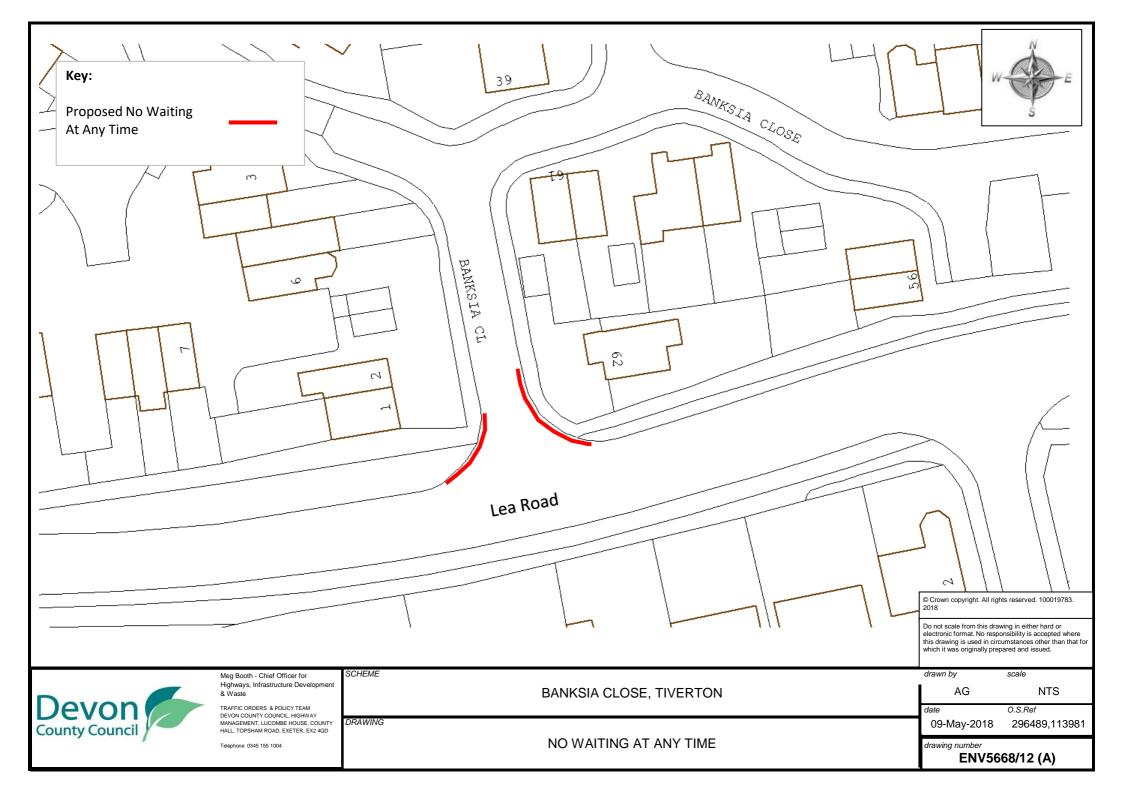




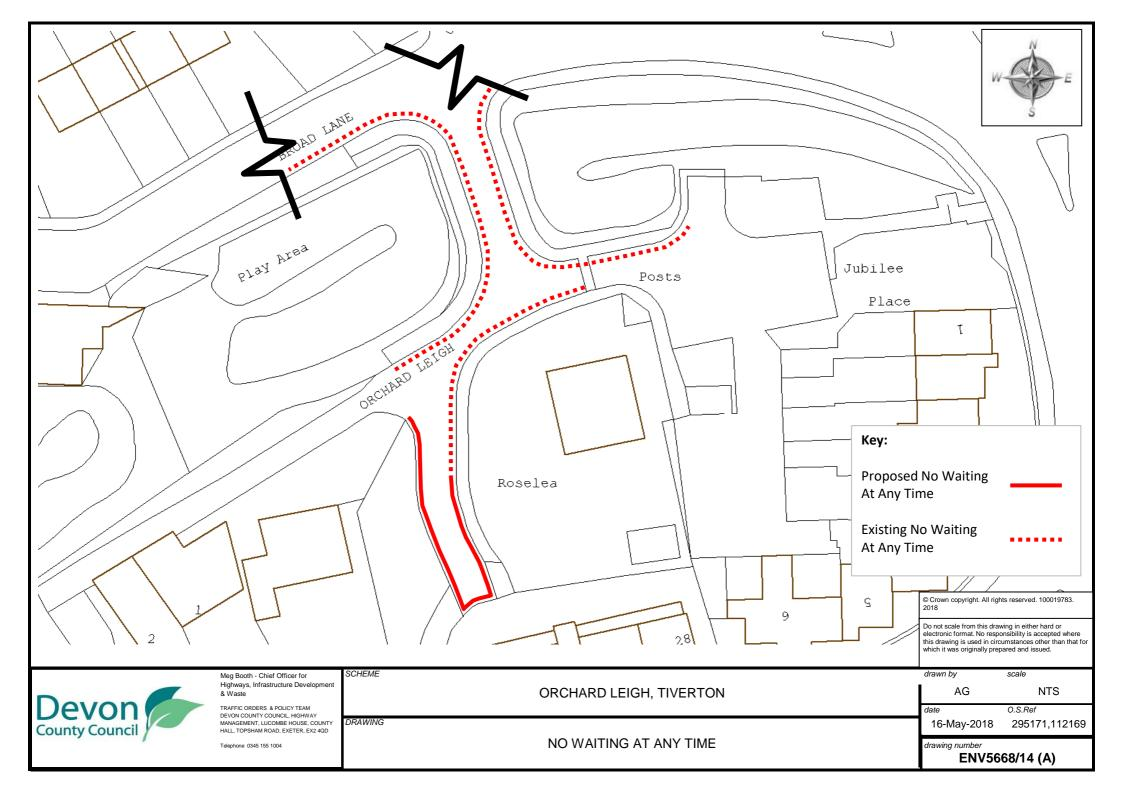


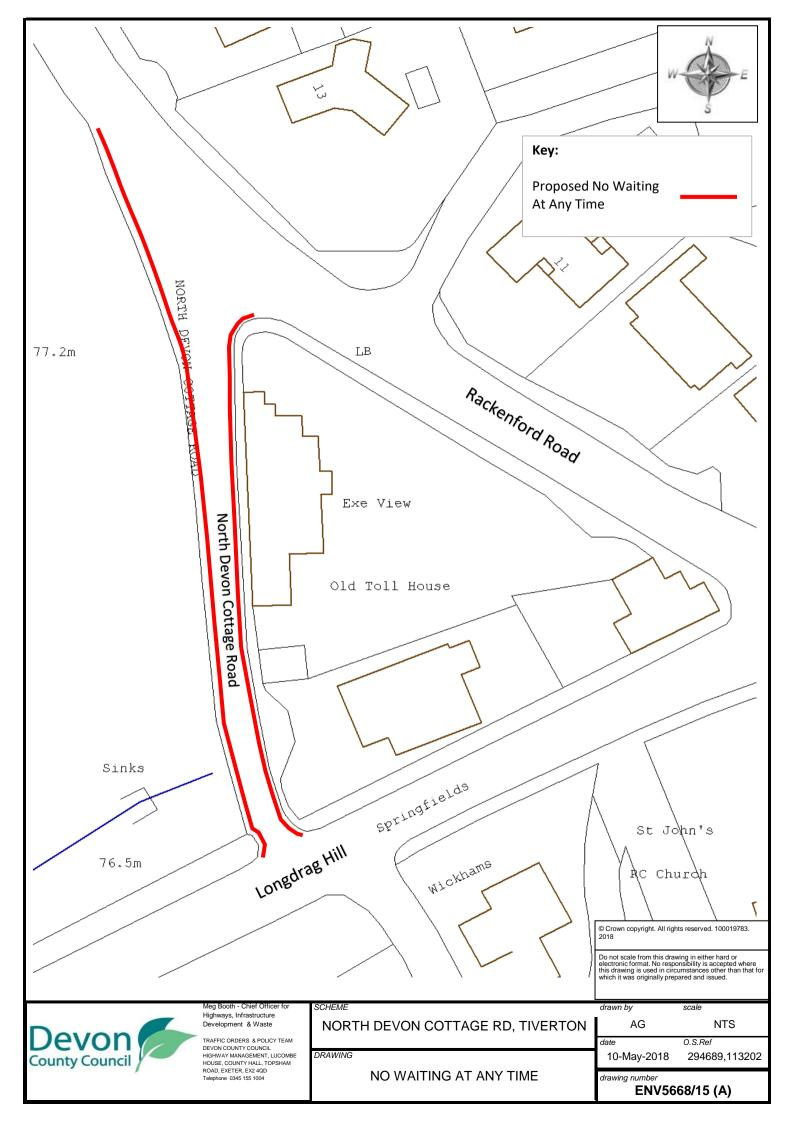


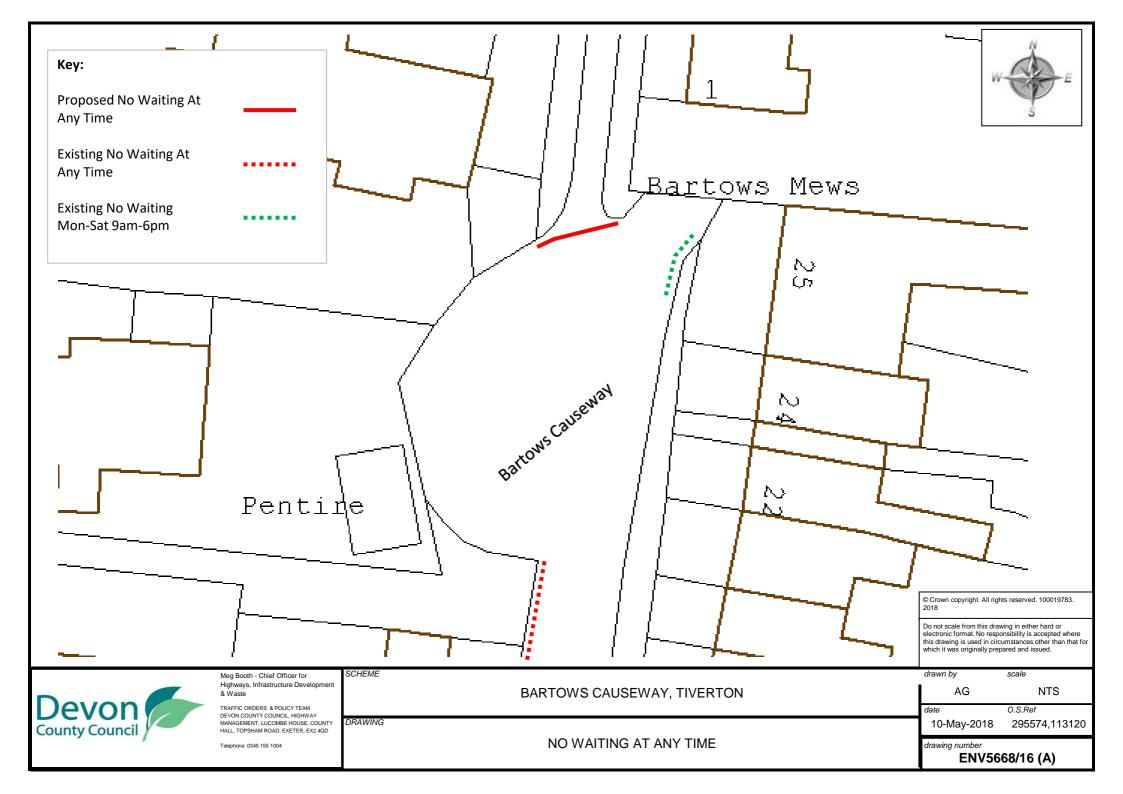


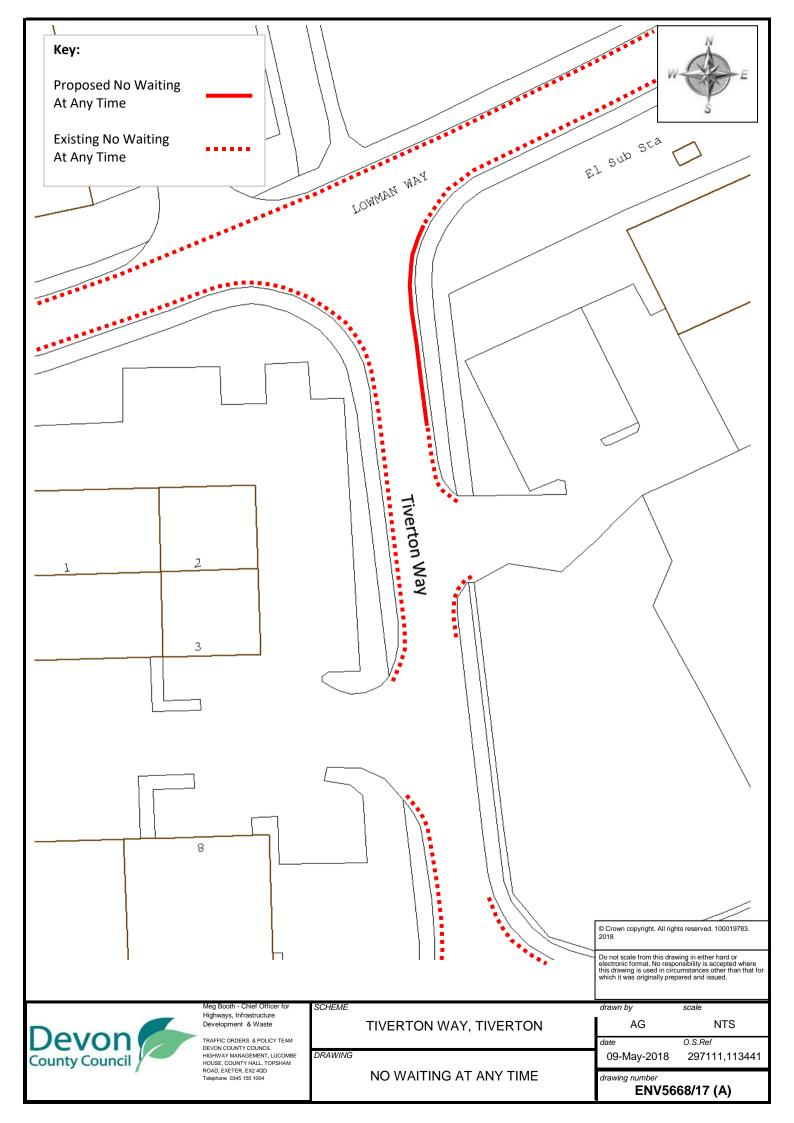


	No change to restrictions, updating TRO to reflect what is on the ground.	
Key: Proposed No Waiting At Any Time	what is on the ground.	
Existing No Waiting At Any Time	79.0m	
Advisory School Keep Clear		
	owleymoor Road	
	62	© Crown copyright. All rights reserved. 100019783. 2018 Do not scale from this drawing in either hard or
Meg Booth - Chief Officer fo	scheme	electronic format. No responsibility is accepted where this drawing is used in circumstances other than that for which it was originally prepared and issued.
Devon County Council	COWLEYMOOR ROAD, TIVERTON	AG NTS date O.S.Ref
County Council		10-May-2018 296284,113377 drawing number ENV5668/13 (A)



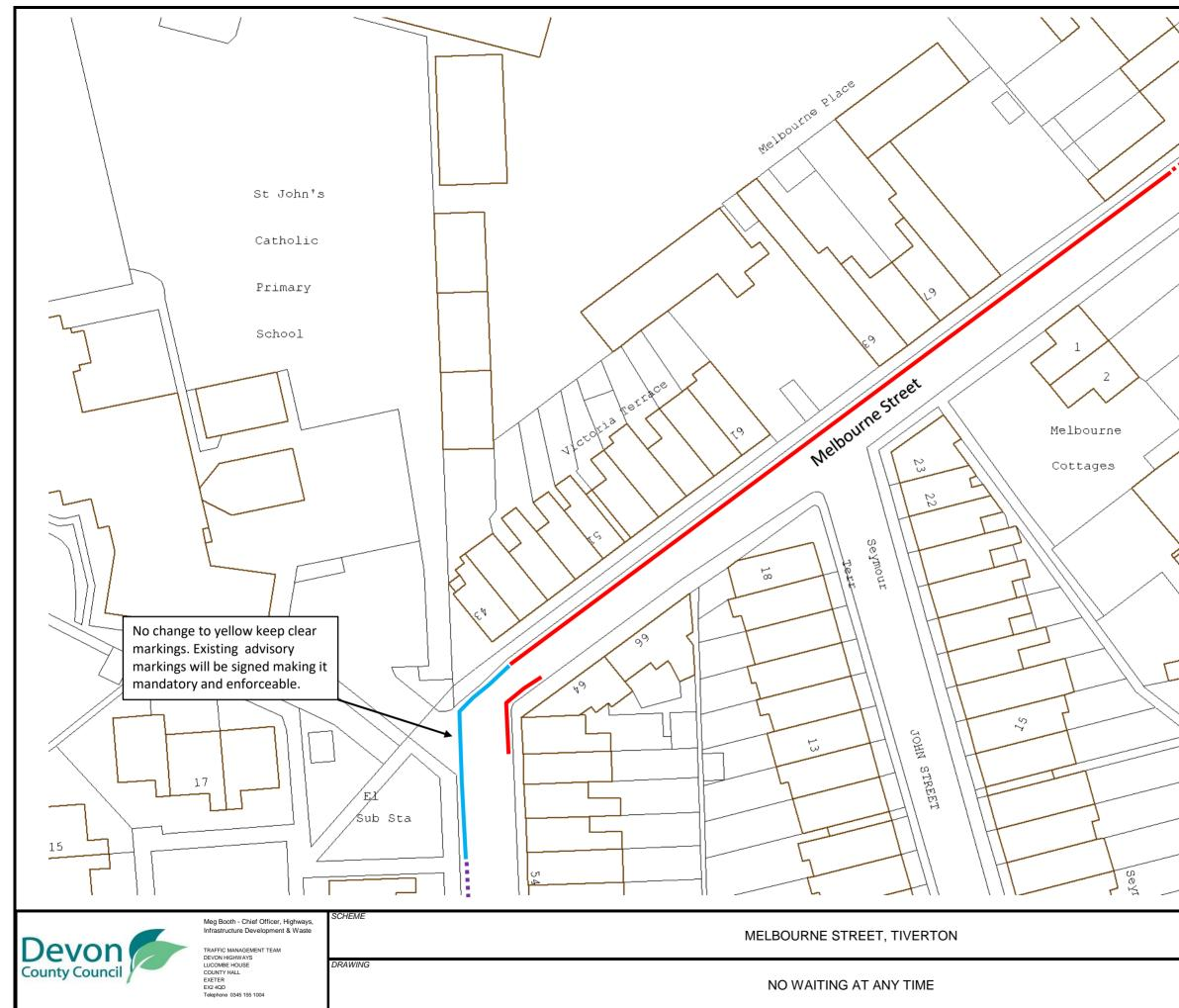






The Moorings	Canal Hill	Swan Cotrage Claremont IO0.0m Lower Byfields	Key: Proposed N At Any Time Tr, At Any Time	e Waiting
	structure Development	CANAL HILL, TIVERTON		drawn by scale AG NTS date O.S.Ref
MANAGEMENT, LU	COUNCIL, HICHWAY ICOMBE HOUSE, COUNTY ORAD, EXETER, EX2 40D 5 1004	NO WAITING AT ANY TIME		09-May-2018 296361,11231 drawing number ENV5668/18 (A)

Key: Proposed No Waiting At Any Time	Halsbury Road	- Weight E
Mackenzie Way	ELSub Sta LB	8
		© Crown copyright. All rights reserved. 100019783. 2018 Do not scale from this drawing in either hard or electronic format. No responsibility is accepted where this drawing is used in circumstances other than that for which it was originally prepared and issued.
	SCHEME HALSBURY ROAD, TIVERTON DRAWING	drawn by scale   AG NTS   date 0.S.Ref   10-May-2018 296633,112560
County Council A HALL, TOPSHAM ROAD, EXETER, EX2 40D Telephone 0345 155 1004	NO WAITING AT ANY TIME	drawing number ENV5668/19 (A)



		W E
Key:	E.C.	
Proposed No Waiting At Any T Proposed School Entrance Clea No Stopping At Any Time Existing No Waiting At Any Tim Existing No Waiting Mon-Sat 9 Existing Advisory Disabled Bay	arway ie	
	material with the perr behalf of the Controll Office © Crown copy or civil proceedings Do not scale from this electronic format. No this drawing is used i	Gara ed from the Ordnance Survey on mission of Ordnance Survey on er of Her Majesty's Stationery right. Unauthorised reproduction 100019783. 2018 s drawing in either hard or responsibility is accepted where n ofroumstances other than that for prepared and issued.
	drawn by AG date 10-May-201	scale NTS 0.S.Ref 18 294937,112792
	drawing number ENV	5668/20 (A)

